Sand dune in Iraq ((effects and ways of treatments))

Dr. fadhil alfarraji

<u>SITE</u>

Iraq is located in the northeastern of the middle east , west Asia between latitude (22.0 - 29.5) north and longitudes (38.45 - 48.45) east and is bounded on the north turkey , on the east Iran , on the west Syria and Jordan , on the south Saudi Arabia and Kuwait . The area of Iraq 438.416 km² , al jazera and north and south badia consist of the total area of Iraq . which divided to :

- Mountain region in north and the north east .
- Eastern highlands .
- •Al- gazera between Tigris and Euphrates rivers in north west .
- •Western desert (northern and southern badia).
- •Alluvial plain .

CLIMATE

Climate of Iraq is characterized in north and north east part cold wet in winter , in summer dry and warm . in other part , winter cold semi dry summer hot . in general characterized as follows :

high average temperature degree .

 Big difference between day and night temperature and between seasons

Low relative humidity.

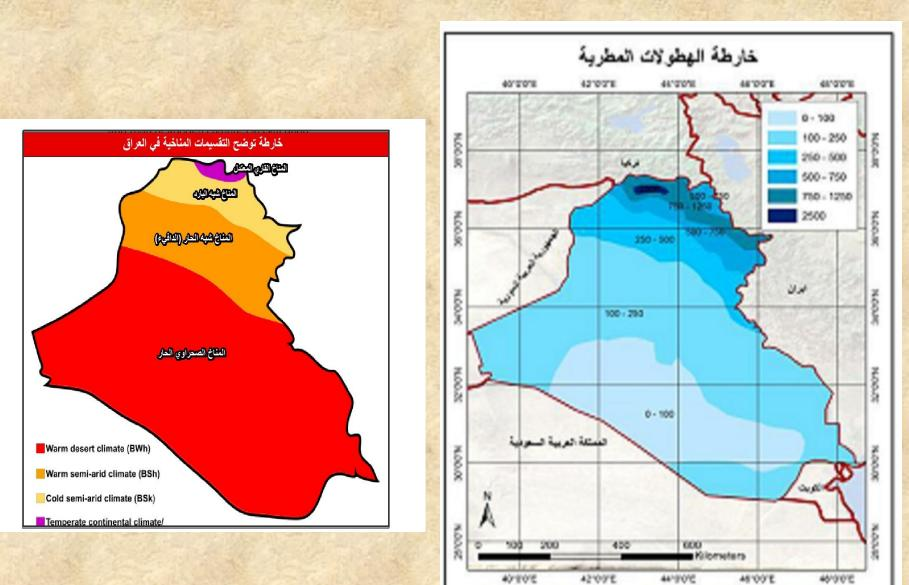
•Big variation in rainfall from 1200 m in up north to 70 mm in down south

• Prevailing wind north and north west during dry months .

Average of rainfall from 1988-2000

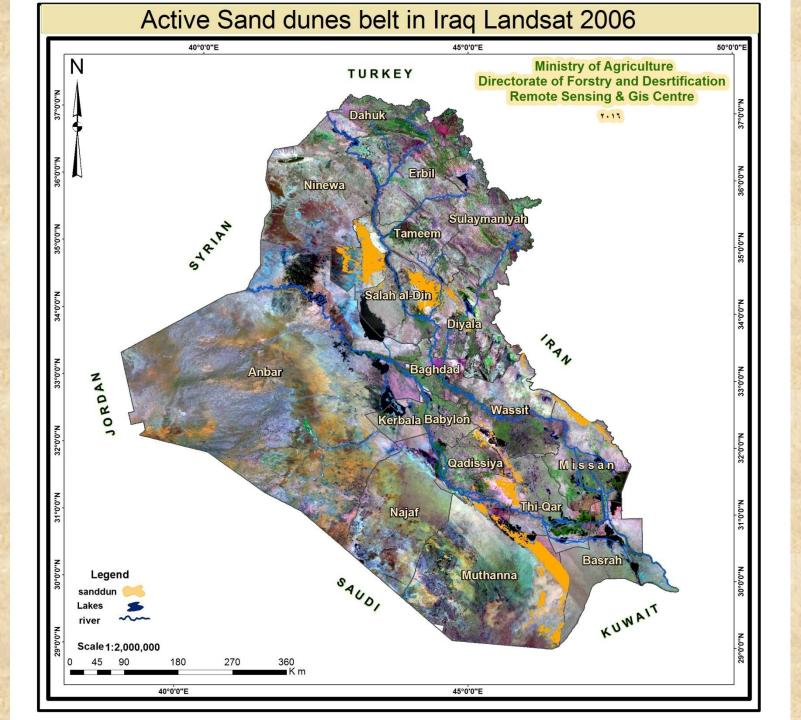
موصل	بغداد	رطبة	بصرة	السزة
594,3	182,9	263,6	105,7	1988
329,3	145,4	125,2	121,4	1989
259,6	123,8	96,1	48,3	1990
405,5	89,4	84,1	247,5	1991
577,1	88,1	114,5	165,2	1992
633,0	192,5	130,6	177,6	1993
439,6	152,9	175,4	153,0	1994
296,2	96,7	230,2	132,3	1995
528,7	98,0	133,4	214,2	1996
360,6	113,8	236,9	232,5	1997
244,8	115,8	80,9	74,2	1998
156,9	58,5	62,6	238,6	1999
233,3	67,6	83,4	130,0	2000

1		1-22. S	1000	11-22.2	and the second		and the	1-22.2	1073	157.67		07.0
	الاشمر											
1 শ	ت2	ت1	ايلول	آب	تموز	حزيران	مايس	نيسان	اذار	شباط	2설	
4	5	3	8	16	20	15	18	9		2	2	19
-	2		1	6	19	14	9	10	1	5	4	19
	3		2	4	5	6	6	2	10	-	-	19
10 - Top	2	1	1	10	6	8	3	6	3	2	1	19
1-1-1-1	2	T.	(k-)	2	6	2	3	1	1		-	19
- 10	-		5	2	and the	2	1	-	2	2	1	19
76-1	-		1	14	13	1	1	3	4	1	11	19
-			1	行	4	3			3		1	19
14 <u>-</u>			1	1	4	4	5		4	T	-	19
	1.0	-	1	1	2	4	3	1	3		1	20

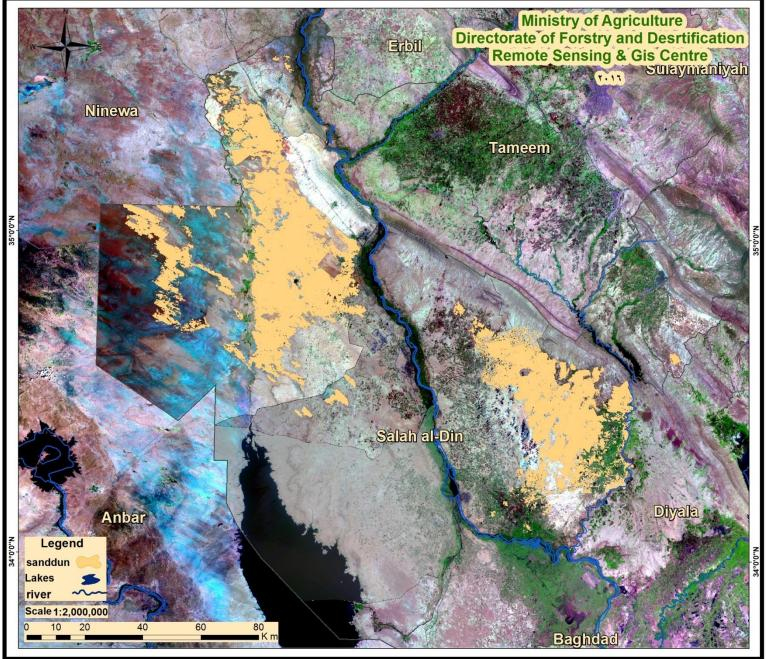


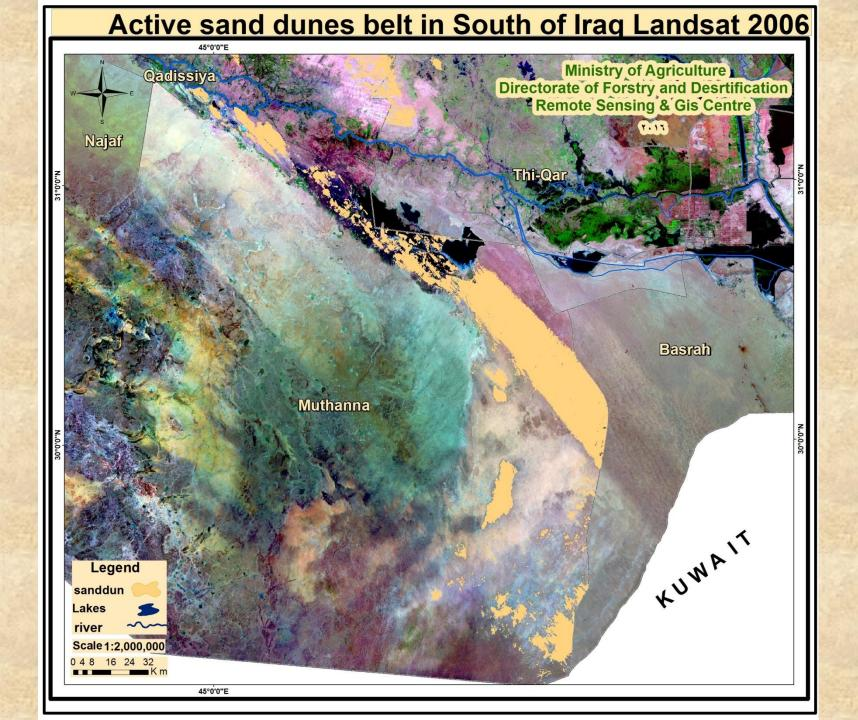
Climate regions in iraq

Distribution of averge rainfull in iraq



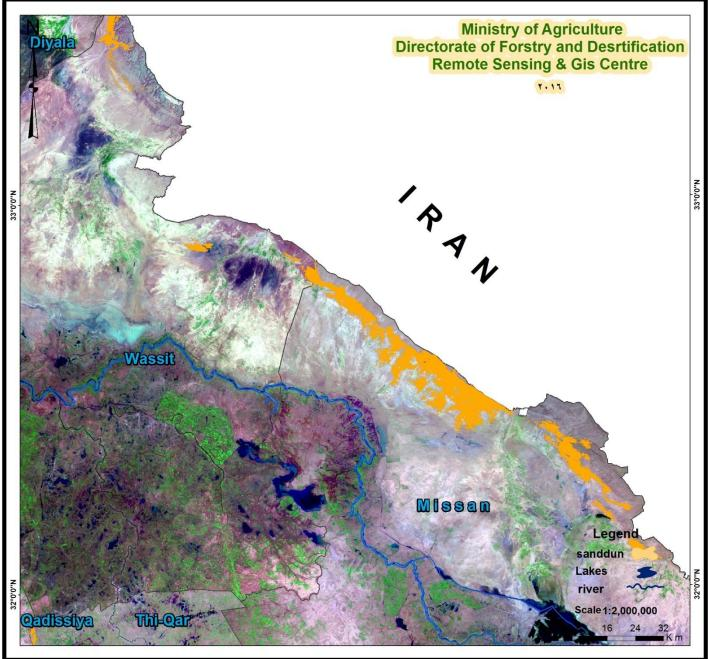
Active sand dunes belt inSalah al-Din landsat 2006











Effect of active sand dunes due to its movement

Railway lines affected by sand movment

كثبان رمليه تغطي سكه حديد بغداد بيجي موصل

Roads lines affected by sand movment

Roads lines affected by sand movment

Fuel steation affected by sand movment



Irrigation gate way affected by sand movment

Main driange canal affected by sand movment



Irrigation canal affected by sand movment

Useing Mechinal and Biological metheds in sand dunes fixation



Covering dunes by heavy soil




Neutral vegetation (Tamarix articulata, prosopis spp) grow densely after two years from covering dunes

Farmers built their houses after sand dunes fixation





Planting long cutting of <u>Tamarix</u> artiulata on the active sand dunes in Salah al din cevernorate
































Water harvesting activities









Desert Oases









Nurseries





Misuse activates














زراعة الفيضات في الصحراء الغربية بألاعتماد على مياه الامطار الذي ادى الى تدهور الغطاء النباتي (الجزء الاسفل من الصورة)/محافظة الانبار طريق القائم -عكاشات الطبيعي